

## 2016 Massive Murray Paddle Ground Crew Maps - Day One

Yarrawonga to Tocumwal

Paddlers Distance = 93km

**Tocumwal** 

To Check points

Day 2

Paddler's chart reference #: 01, 02, 03

**Important Note:** 

Remember to remove your

boat's number plate before

departing the finish line



Check-points by Road - Day One

### Start

800m downstream from the Yarrawonga Weir, on the bank at the rear of the Holiday Park.

#### A Check-point Australia

Boomanoomana State Forest. Follow the arrows. Turn LEFT at Ruwolts Road off the main road. Park as directed. Caravans & trailers to be left at turnoff on the bitumen.

#### B Check-point Baiame

Follow the arrows - Good access

#### Check-point Cummeragunja

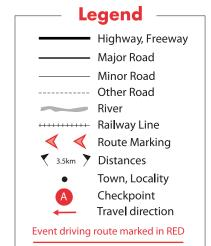
Thompson's Beach, Cobram. Turn off the main road just over the bridge.

#### D Check-point Dhungalla

Turn RIGHT onto Racecourse Road and drive to the end of the road.

Drive to Tocumwal. Turn right at the roundabout. Follow the signs to the finish.

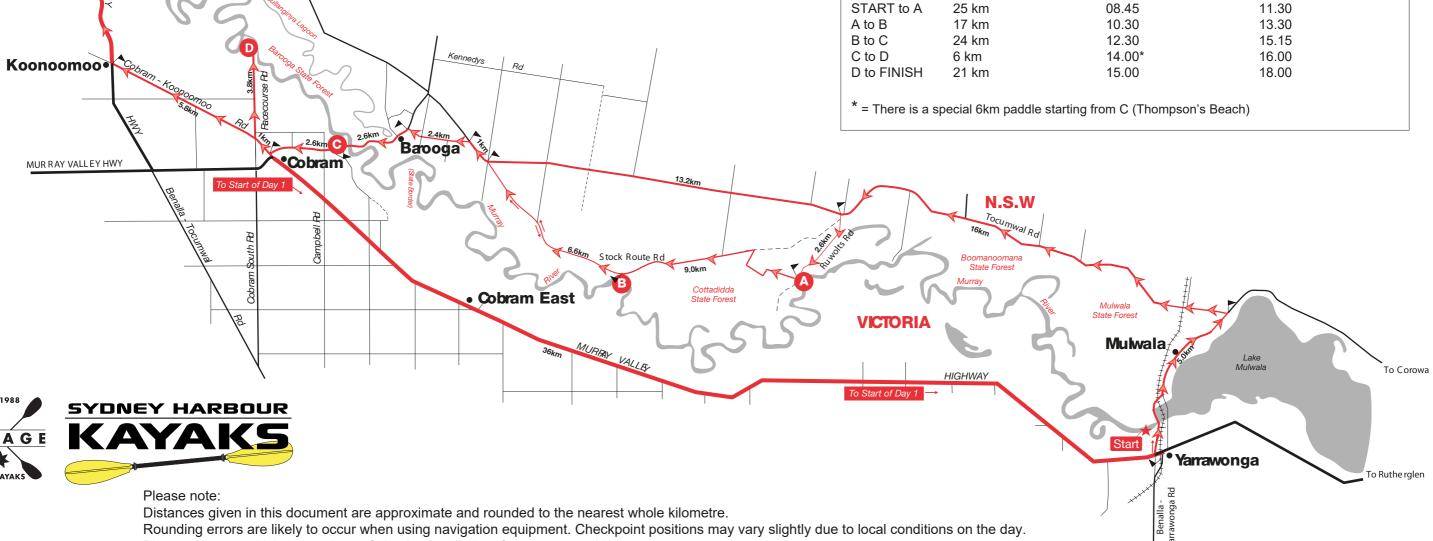
# Follow the ARROWS



Closed

−Stage:	Distance (km)	First Craft (ETA)	Check-point
START to A	25 km	08.45	11.30
A to B	17 km	10.30	13.30
B to C	24 km	12.30	15.15
C to D	6 km	14.00*	16.00
D to FINISH	21 km	15.00	18.00

To Benalla



Please take care driving in and out of checkpoints in the often dusty conditions.

DRIVERS: NEVER SPEED - BE SAFE & help keep the Massive Murray Paddle accident free.

# 2016 Massive Murray Paddle Ground Crew Maps - Day Two

Tocumwal to Picnic Point Paddlers Distance = 94km Paddler's chart reference #: 04, 05, 06





Please note:



#### Start

Tocumwal at the Tocumwal Boat Ramp - Follow signs

#### A Check-point Australia

Is located on the side of the Lower River Road. Park along the road and walk in to the check-point.

#### Check-point Baiame

Is located along the Milawa River Road. The check-point is along a track 400m off the road. Drive slowly as you are in a high dust area. Park on the side of the road and walk in.

#### Check-point Cummeragunja

Continue along the Milawa River Road. The check-point is located on the side of the road. Drive slowly as you are in a high dust area. Park on the side of the road and walk in.

#### D Check-point Dhungalla

Continue along the Milawa River Road. The check-point is located in a cleared area with plenty of parking off the road.

### Finish

The finish is at the Picnic Point Boat Ramp. Watch out for cattle and kangaroos on sections of the road. Park in the marked bays.

#### Legend Highway, Freeway Major Road Minor Road Other Road River Railway Line Route Marking ₹ 3.5km ➤ Distances Town, Locality Checkpoint Travel direction Event driving route marked in RED

# Follow the ARROWS

−Stage:	Distance (km)	First Craft (ETA)	Check-point Closed -	7
START to A	26 km	09.20	11.30	
A to B	18 km	11.00	13.00	
B to C	16 km	12.00	15.15	
C to D	22 km	14.00	16.30	
D to FINISH	12 km	15.00	18.00	
		To I	To Finley The First Park Turn left into Lowe	r River Rd here.
Avendrina		ed Rd	Note: Some section may not be suitable	ns are dirt roads
	ower River Rd N.S.W	John Lower finer Rd	Tuppal Rd	Tocumwal
3.5	A			Start
wa te est	VIC	CTORIA C	GOULBURN	<b>.</b>
55 Km. All		Old Coach Bd		
	Morgans Rd Crawfords Rd Beauii - Mywe	_     /	Mywee Mywee Rd	) VALLE
	Morgans Mill Ro Beauii – Mywe		ice Rd	Koonoomoo
Rd	Bearii East Rd	Rd   Rd   Fd   Fd   Fd   Fd   Fd   Fd	문 Paril East Rd Maldment 모 Rd	
• Bearii		, Be	earil East Rd Maldment ≃ Rd	

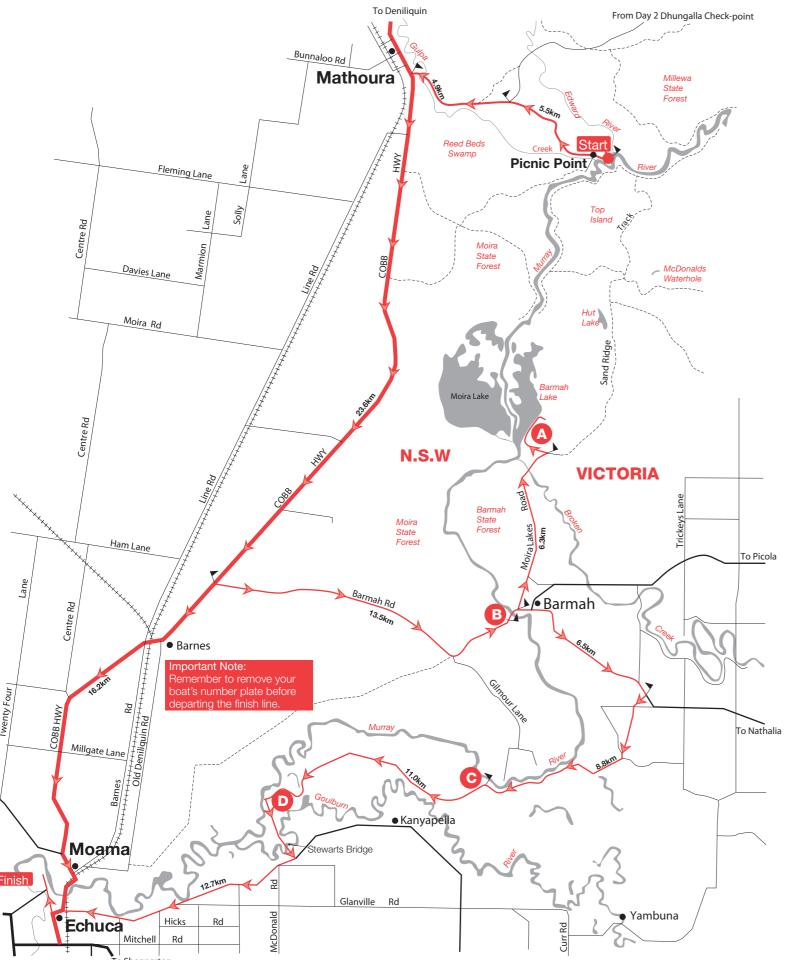
State Board  State Board  Moroco Weel  Moroco East  Legisland  Million Bid  11.70m  Moroco Weel  Moroco East  Legisland  Moroco East  Legisland  Moroco East  Legisland  Moroco East  Legisland  Moroco East  N.S.W  Moroco East  No.S.W  Moroco East  N.S.W  Moroco East  No.S.W  Moroco East  No.S.W  Moroco East  N.S.W  Moroco East  No.S.W  Moroco East  N.S.W  N.S.W  N.S.W  Moroco East  N.S.W  N.S.W  Moroco East  N.S.W  N.S.W  N.S.W  N.S.W  N.S.W  Moroco East  N.S.W  N.	Distances given in this document are approximate and rounded to the nearest whole kilometre. Rounding errors are likely to occur when using navigation equipment. Checkpoint positions may vary slightly due to local conditions on the day. Please take care driving in and out of checkpoints in the often dusty conditions.  DRIVERS: NEVER SPEED - BE SAFE & help keep the Massive Murray Paddle accident free.  To Deniliquin	START to A A to B B to C C to D	Distance (km)  26 km  18 km  16 km  22 km	09.20 11.00 12.00 14.00	11.30 13.00 15.15 16.30
	Morroco West  Mo	C to D D to FINISH  Avendina Station  Beari	22 km 12 km  Lower River Rd Station  Bearii East  Rd  Ulupna	14.00 15.00  Red  Red  Red  Red  Red  Red  Red  R	To Finley  Turn left into Lower River Rd here. Note: Some sections are dirt roads may not be suitable for caravans.  Tuppal Rd  Tocumwal  Start  Tocumwal  HWY  Tocumwal  Tocumwal  Tocumwal  Tocumwal  Tocumwal

## **2016 Massive Murray Paddle Ground Crew Maps - Day Three**

Picnic Point to Echuca

Paddlers Distance = 78km

Paddler's chart reference #: 06, 07, 08, 09



#### Check-points by Road - Day Three

At Picnic Point Boat Ramp - 50km (one hour) from Echuca via Cobb Hwy

## A Check-point Australia

Drive down to Barmah. LEFT at Moira Lakes Road and drive to the end. Left into the Barmah Lakes Visitors Area Parking Lot (this road distance is

#### B Check-point Baiame

Is located along the Victorian side of the Barmah Bridge at the boat ramp. You can also use the field on the NSW side of the bridge.

#### Check-point Cummeragunja

Road side with easy access - Drive slowly as you are in a high dust area.

#### D Check-point Dhungalla

Road side with easy access - Drive slowly as you are in a high dust area.

### lFinish

The finish is at the Victoria Park boat ramp in Echuca (via Scenic Drive).

HINT: make sure you don't forget your dancing shoes at the end of Day 3. The DJ at the finish line keeps the music loud.

#### Legend Major Road Minor Road Other Road River Railway Line Route Marking ₹ 3.5km ➤ Distances Town, Locality Checkpoint Travel direction Event driving route marked in RED

# Follow the ARROWS

Stage:	Distance (km)	First Craft (ETA)	<b>Check-point Closed</b>
START to A	20 km	09.45	12.00
A to B	8 km	10.30*	13.00
B to C	12 km	11.30	14.30
C to D	18 km	12.45	15.30
D to FINISH	20 km	14.45	17.45





Distances given in this document are approximate and rounded to the nearest whole kilometre.

Rounding errors are likely to occur when using navigation equipment.

Checkpoint positions may vary slightly due to local conditions on the day.

Please take care driving in and out of checkpoints in the often dusty conditions.

DRIVERS: NEVER SPEED - BE SAFE & help keep the Massive Murray Paddle accident free.

